RTC Pedestrian Safety Initiatives






Safety is RTC's Guiding Principle



- Safety guides transportation planning
- Safety is a key factor in project selection
- Safety is the focus of project design
- Safety awareness is an RTC message to the community




Ongoing Programs in 2040 RTP



- ADA Accessibility Improvements
- Pedestrian & Bicycle Facility Improvements
- Traffic Signals, ITS, Operations & Intersections Improvements
- Pavement Preservation





Recent Pedestrian Safety Projects

Welcome to the

Established 190

From 2013-2015 RTC Installed

- 43.5 miles of bike lanes
- 18.6 miles of sidewalk
- 318 ADA compliant curb ramps



4th St/Prater Way BRT– under construction (2017) McCarran/Pyramid Improvements – under construction (2017) SE McCarran Widening/Shared use path (2015) Prater Way – Stanford to Sparks Blvd – ped ramps/sidewalk/crosswalks (2014) El Rancho Dr – Victorian to Prater – ped ramps/sidewalk/crosswalks (2014) Silverada – Fantastic to 9th St – Improved sidewalks & Transit stops (2014) Nichols – Victorian to Howard – Cycletrack with Bike signal @ McCarran (2012) Greenbrae Dr – El Rancho to Sullivan – ADA ramps & sidewalk (2012) Prater Way – View to 22nd - ADA ramps & sidewalks (2012)

Major Corridor Improvements in Development



4th St. / Prater Way RAPID Under Construction



Virginia Street RAPID to UNR in Design



Install sidewalks and street trees Underground utilities Add bike lanes ADA Improvements

Reconstruct Midtown sidewalks Improve crosswalks Add street trees ADA Improvements

Safe Routes to School



- Funded by RTC
- Supports education & awareness
- School zone operational improvements
- Special events & equipment



Education & Awareness



- Bike/Ped lights
- RTC SMART TRIPS program
- Bike Map
- Multimedia information campaigns
 - RTC website
 - The Road Ahead
 - TV ads & billboards
 - Social Media & videos
- Community events



Pedestrian Safety Decals





Pedestrian Safety Decals Locations


RTC

City of Sparks:

- McCarran between I-80 & Nichols
- Prater between I St. & McCarran
- Sparks Blvd. between Howard & Baring
- Oddie Blvd. between Sullivan & El Rancho
- Pyramid between Greenbrae & Holman

City of Reno:

- California & Nixon
- Liberty & Hill
- Lake & Commercial
- Virginia & Bridge(north & south sides)
- Sierra & Bridge (north & south sides)
- Virginia & St. Lawrence
- Robb Dr. & Promontory Dr.



Pedestrian Safety Decals Locations

Washoe County School District:

- Baring & Sparks Blvd.
- Plumb Lane & Harvard
- South Meadows & Double Diamond
- Mae Anne & Ambassador (4-way STOP)
- Smithridge & Neil Road
- Stead Blvd. & Silver Lake Road

University of Nevada, Reno:

- Record & Evans
- Artemisia & North Virginia
- 1300 block of North Virginia
- 10th St. and North Virginia
- 15th St. & East Stadium
- 17th St. & West Stadium
- 1700 block of North Virginia
- Evans Street @ Republic Apts.





Questions & Discussion



RTC of Washoe County Contacts

Lee Gibson, AICP Executive Director Igibson@rtcwashoe.com

Amy Cummings, AICP LEED Director of Planning acummings@rtcwashoe.com Brian Stewart Director of Engineering, P.E. <u>bstewart@rtcwashoe.com</u> David Jickling Director of Public Transportation/Operations <u>djickling@rtcwashoe.com</u>

Michael Moreno Public Affairs Manager <u>mmoreno@rtcwashoe.com</u>

Dan Doenges Planning Manager <u>ddoenges@rtcwashoe.com</u>

rtcwashoe.com

Thank you!

Your RTC. Our Community.

